# An archaeological evaluation at the Mercury Flats, Balkerne Gardens, Colchester, Essex July-August 2005

# report prepared by Howard Brooks and Laura Pooley,

# on behalf of Balkerne Gardens Trust plc

CAT project ref: 04/8e Colchester Museums accession code: 2004.349 NGR: TL 9927 2530.



**Colchester Archaeological Trust** 

12 Lexden Road, Colchester, Essex CO3 3NF

tel.: (01206) 541051 tel./fax: (01206) 500124

email: archaeologists@catuk.org

**CAT Report 331** August 2005

# **Contents**

1	Summary	2
2	Introduction	2
3	Archaeological background	2
4	Aim	3
5	Methods	3
6	Results	3
7	Finds	7
8	Discussion	15
9	Archive deposition	15
10	Acknowledgements	15
11	References	16
12	Glossary	16
13	Appendix 1: AOD Heights	18
	Appendix 2: context data	19

after p 20 **Figures** 

EHCR summary sheet

- List of figures
  Fig 1 Trench location plan.
  Fig 2 Trench 1: section and Trench 2: plan.
  Fig 3 Trench 2: section.
  Fig 4 Trench 3: plan and section.
  Fig 5 Trench 4: plan and section.
  Fig 6 Trench 5: plan and section.

# 1 Summary

This site lies in Insula 17 of the Roman town just a few metres away from the west gate (Balkerne Gate) that gave access to the main Roman route to London (Londinium) via Chelmsford (Caesaromagus).

It is proposed to demolish an existing building, and rebuild on the same site. The archaeological evaluation had two main aims: first, to measure the position of the highest significant archaeological deposits in relation to modern ground level; second, to assess their date, importance, and condition.

Five evaluation trenches were cut, four to the north of the present Mercury Flats, and one to the south (ie on the Mecury Theatre side). All five trenches showed that the highest siginficant deposits were Roman in date, and lay at (no higher than) 1.50m below modern ground on the south side of the site, and between 0.70-1.00m below modern ground on the north side of the site. In terms of absolute heights AOD, the top of the Roman deposits was below 31.38m on the south side of the site, and between 31.62m and 31.97m AOD on the north side.

As well as a number of modern, post-medieval and medieval features and layers, the archaeological remains exposed included two in situ Roman walls (one partially robbed), a Roman mortared structure (either a floor or a wall), several Roman floor and dump layers and a complete Roman pot probably buried as a foundation deposit. A large quantity of Roman material (brick and tile, pottery, animal bone, etc) was recovered from the site including three late Roman coins.

## **2** Introduction (Fig 1)

- 2.1 This is the archive report on an archaeological evaluation by five trenches carried out at the Mercury Flats, Balkerne Gardens, Colchester, Essex (Fig 1).
- 2.2 The archaeological work was carried out by the Colchester Archaeological Trust (CAT) on behalf of the Balkerne Gardens Trust, via Stanley Bragg Partnership Ltd. Site work took place between 25th July and 5th August 2005, and post-excavation work up to 31st August 2005. Planning permission for development is being sought at the time of writing.
- 2.3 The development site is situated on the south edge of the Balkerne Gardens, and north of Balkerne Passage. The centre of the present Mercury Flats is at National Grid Reference TL 9927 2530. The site slopes down from south to north, losing 0.78m in height in the area affected by this evaluation.
- 2.4 This report mirrors standards and practices contained in Colchester Borough Council's Guidelines for the standards and practice of archaeological fieldwork in the Borough of Colchester (CM 2002) and Guidelines on the preparation and transfer of archaeological archives to Colchester Museums (CM 2003), the IFA's Standard and guidance for an archaeological field evaluation (1999) and Standard and guidance for the collection, documentation, conservation and research of archaeological materials (IFA 2001). The guidance contained in the documents Management of archaeological projects (MAP 2), Research and archaeology: a framework for the Eastern Counties 1. Resource assessment (EAA 3), Research and archaeology: a framework for the Eastern Counties 2. Research agenda and strategy (EAA 8), and Standards for field archaeology in the East of England (EAA 14) was also followed.

### 3 Archaeological background

- **3.1** The site lies within the historic Roman and medieval town of Colchester.
- 3.2 Colchester has been the subject of antiquarian and archaeological interest for some centuries, culminating in modern large-scale archaeological excavations in the town centre and suburbs. There is a large corpus of published information on the town's archaeological and historical background (*CAR* 1, *CAR* 3, *CAR* 6, *CAR* 9, Crummy 1997, Hawkes and Hull 1947, Hull 1958).
- 3.3 Within the Roman town, the Mercury Flats are almost due east of the Balkerne Gate (the west gate of the Roman town) and as a consequence the flats are directly over the top of the Roman street running east-west through the Balkerne Gate. The main part of

Balkerne Gardens lies within Insula 17a to the north of the street, with the entrance gate area in Insula 17b to the north. A north-south Roman street passes through Balkerne Gardens, running under the conservatory at Freda Gunton Lodge.

- 3.4 Numerous archaeological discoveries have been recorded in this area over many years. Outside the site, large-scale excavations were carried out on the site of the Mercury Theatre in 1965 (Holbert 1966), and the present theatre scenery store was the subject of an evaluation in 1997. Holbert's excavations produced a tessellated floor and a wall to a later Roman house fronting the Roman street. Earlier clay floors were also found as well as the remains of a north south 'service road' and a possible kiln. There was also evidence of Saxon occupation at the site.
- 3.5 Extensive Roman remains have been found within Balkerne Gardens. A Roman tessellated floor was recorded on the south edge of Balkerne Gardens, close to the north edge of the present Parsley House (Hull 1958). Other Roman material has been recorded in front of Papillon House (Gas Board trench in 1975), in advance of the extension of Freda Gunton Lodge and Parsley House (1977 and 1978), on the site of the lift shaft (1986), at Freda Gunton Lodge (the 1994 and 1995 extension), and in 1999, when the Roman gravel street running through Balkerne Gardens was found under the conservatory (source, *CAT Report* 60)

### 4 Aim

The aim of the evaluation was to identify and record the location, depth, nature, quality and date of any archaeological remains exposed in the trenches.

#### 5 Method

- 5.1 Five trenches were located within the site. Trenches 1 to 4 were located on the north side of existing building (Fig 1). They were: Trench 1, 1.2m by 2.2m; Trench 2, 1.4m by 2.2m; Trench 3, 2.45m by 1.3m; and Trench 4, 1.6m by 1.2m. Trench 5 was located on the south side of the existing building. Trench 5 was 1.1m by 0.75m. All trenches were CAT scanned before excavation began.
- 5.2 Trenches 1 to 4 were machine dug with a flat-edged ditching bucket in shallow spits to the first archaeological layer. All archaeological features and layers were then cleaned and excavated by hand. Trench 5 was completely excavated by hand.
- **5.3** Individual records of excavated contexts, layers, features and deposits were entered on CAT pro-forma record sheets
- **5.4** All trenches, features and deposits were manually planned at 1:20 and sections drawn at either 1:10 or 1:20. A digital survey of the site was also produced.
- **5.5** A photographic record was kept consisting of general site and trench shots and shots of all archaeological features.
- **5.6** A metal detector was used to scan all key deposits and spoil heaps.

# 6 Results (Figs 2 - 6)

**6.1** Trench 1 (Fig 2 – section only)

Trench 1 should have been a trench 2.2m x 1.2m but it was crossed by two service pipes and a brick wall so excavation was limited to an area of 1.00m x 0.85m. Three layers of modern and post-medieval topsoil (L1, L18 and L19: approximately 1.00m thick) were dug to a depth of 31.97m AOD where the first Roman layer was revealed. This Roman layer (L20) was a light yellowish-brown silty clay. Clay deposits of this type are commonly found in Colchester, and are usually interpreted as soil dumped to raise ground level before the construction of Roman buildings (usually town-houses) in the 2nd or 3rd century AD. The dumped soil itself is derived from earlier buildings whose clay walls have been demolished, and the site leveled off in preparation for the new building.

In summary, the following sequence may be suggested for the deposits in this trench (earliest at bottom):

L1: modern topsoil L18: modern topsoil L19: post-medieval topsoil L20: Roman soil dump Excavation of this trench stopped at a depth of 31.89m AOD.

#### **6.2** Trench 2 (Fig 2 - 3)

Trench 2 was 2.2m x 1.4m. Between 0.44m and 0.74m of modern and post-medieval topsoil (L2) was removed by machine which revealed a thin strip of brick and concrete debris (F2) at 31.93m AOD. When a similar feature was seen in Trench 3 (below) it became clear that this was the footing of a brick wall which used to run across the north side of the Mercury Flats, but had since been demolished to make way for the construction of the garden beds. A robber trench (F1) associated with the removal of the wall was identified in section, but had been removed during machining. Below the brick wall footing a thin layer of dark soil (L8) was then removed to reveal the top of the first Roman deposit at 31.78m AOD.

This first Roman deposit consisted of a layer of medium brown clay (L9) at 0.26m thick. Layer 9 is a Roman layer of dumped soil equivalent to L20 in Trench 1 (see above). The floors that would have lain over L9 have not survived but the line of one of the house walls was identified through robber trench F3. In the robber trench the stone robbers had removed the best quality stone blocks from the Roman footing and had dropped back into the trench the low quality pieces of stone and mortar debris. The layers identified in robber trench F3 were (from top to bottom): L11 and L12 (layers of mortar, tile and septaria debris, the former with a higher content of dark soil); L13 (a thin layer of a mid brown silt mixed with lumps of septaria and a pale yellowish-brown mortar); and L10 (a layer of gravel which was probably re-deposited when gravel surface L15 (see below) was cut by the robber trench). Below these layers of the robber trench part of the wall (F9) had survived. The remains of this wall (at 0.20m thick) consisted of pieces of tile/brick and stone set into a hard yellowish-brown mortar.

The remains of the wall (F9) and the clay dump layer (L9) represent the latest phase of Roman building activity in this trench. However, further excavation underneath these features and layers revealed earlier phases of activity. Layer 9 had been dumped over a sequence of earlier deposits. The highest was a 0.09m thick band of clean brown clay (L14), which was almost certainly a floor level. This lay over a substantial layer of gravel (L15). It is difficult to establish from this small sample whether the gravel was an earlier surface, or whether it was simply the foundation for clay floor L14. In the view of this writer, the former is more likely. No dating evidence was obtained from this sequence, but the fact that the layer under the gravel (L16) contained several lumps of red-burnt clay (L17) would suggest a post-Boudican date.

A small cut (F11) of indeterminate form through the surviving wall (F9) also revealed a sequence of earlier deposits. Immediately below F9 was a 0.12m thick layer of compacted gravel (L22) which was set into a mid-brown sandy silt. This layer could have either been an early surface or the foundation for the wall F9. This gravel layer sealed two earlier layers of clay. The first layer (L23), located immediately below L22, was a 0.29m thick layer of a light brown-grey silty clay which contained numerous charcoal patches. The bottom layer of the sequence (L24), which was sealed by L23, was a light grey clay. It was impossible to determine, from the small area excavated, what these layers are likely to be – it is possible that, as with layers L9, L14 and L16, they were either soil dumps from earlier buildings or were earlier floors.

In summary, the following sequence may be suggested for the deposits in this trench (earliest at bottom):

L2: post-medieval and modern topsoil
F1: wall demolished (20th century)
F2: brick wall constructed (19th -20th century)
L8, L3: post-medieval soils accumulate over site
F3 (L10, L11, L12, L13): robber trench: Roman walls robbed in medieval period
F11: small cut made through Roman wall F9
F9: surviving Roman wall: 1st – 2nd/3rd
LAYERS CUT BY F9:L9: Roman soil dump: later 2nd century?

L 1.4: clay floor: 2nd contury AD

L14: clay floor: 2nd century AD

L15: gravel surface: late 1st - early 2nd century L16/L17: soil dump: later 1st century AD? LAYERS SEALED BY F9:-L22: gravel surface or foundation for wall F9

L23: clay floor or dump: ?1st<sup>t</sup> – 2nd century

L24: clay floor or dump

Excavation of this trench stopped at a depth of 30.48m AOD.

#### **6.3** Trench 3 (Fig 4)

Trench 3 should have been a trench 2.45m x 1.3m but it was crossed by two modern pipe trenches so excavation was limited to a triangular shaped area 1.94m long by 1.26m wide. Most of the post-medieval topsoil layer (L3) was removed by machine, down to a thin strip of brick and concrete debris (F2), which was the footing of a recent brick wall removed from this spot to allow for the construction of the present garden beds. A robber trench (F1) associated with the removal of the wall was identified in section, but had been removed during machining. Feature 1 and F2 were also seen within Trench 2.

Under (and around) footing F2 an approximately 0.60m thick layer of post-medieval soil (L6) was removed by hand. This revealed a Roman layer of brown clay (L7) and part of a Roman wall (F4) at 31.85m AOD. Layer 7 was a layer of dumped soil (equivalent to L20 in Trench 1 and L9 in Trench 2) and F4 was the remains of a wall that had been cut through L7. The construction cut for the wall was numbered F7.

In summary, the following sequence may be suggested for the deposits in this trench (earliest at bottom):

L3: modern topsoil

F1: wall demolished (20th century)

F2: brick wall constructed (19th -20th century)

L6: modern topsoil

F4: wall of a Roman house

F7: construction cut for the wall of a Roman house: 3rd - 4th century

L7: Roman soil dump: 3rd - 4th century

Excavation of this trench stopped at a final depth of 31.49m AOD.

#### **6.4** Trench 4 (Fig. 5)

Trench 4 was 1.6m x 1.2m. A thick (0.40-0.50m) layer of modern topsoil (L4) was removed by machine. A modern cable trench (F5 – for an electrical conduit) was cut into this layer of modern topsoil but was removed to reveal the archaeological deposits below (the electrical conduit itself was left hanging across the trench). Once L4 had been removed, F8, a probable medieval robber trench or pit, was revealed. During excavation, L5 and F6 were identified as a separate layer and feature respectively. However, it has since become apparent that they were both silty loam layers within F8. Feature 8 cut through a number of Roman layers and down onto a Roman feature.

On the western edge of the trench F8 had cut through brown clay layer L29, which was probably a Roman soil dump (found at a height of 31.62m AOD). Layer 29 was only partially excavated to a depth of about 0.05-0.10m and excavation on the western side of the trench stopped at this point (31.57m AOD). Most of a jar was recovered from the top of this layer and may represent the remains of a foundation deposit.

On the eastern side of the trench F8 had cut through two Roman layers – L21 (a brown loamy sand and orange clay) and L26 (a brown silty clay). A mid brown clay layer, L28 (Layer 28 was originally given the number F10. Finds from F10 should be viewed as finds from L28), was found sealed under L26. These layers are probably also Roman soil dumps. From the dating evidence it would appear that L29 was the latest soil dump, followed by L21, then L26 and L28. Due to the disturbance caused by F8 on the eastern side of the trench, and the fact that excavation stopped at L9 on the western side it is uncertain if L29 did seal these earlier layers.

Directly underneath F8, in the middle of the trench, was the remains of a Roman mortared structure (F12). This feature could have been either a wall or the eastern edge

of a floor. As L29 (on the western side of F12) was not fully excavated, we are uncertain as to whether this structure continued eastwards (making it a floor) or stopped (making it a wall). This feature appears to have been sealed by the soil dump layers mentioned above.

In summary, the following sequence may be suggested for the deposits in this trench (earliest at bottom):

F5: modern electrical cable
L4: modern topsoil
F8 (L5 and F6): medieval robber trench/cut
L29: Roman soil dump: mid 3rd - late 3rd/early 4th
L21: Roman soil dump: early 2nd – early-mid 3rd century
L26: Roman soil dump: early 2nd – early 3rd century
L28(F10): Roman soil dump
F12: Roman floor or wall

Excavation of this trench stopped at a final depth of 30.87m AOD.

### 6.5 Trench 5 (Fig. 6)

Trench 5 was 1.1m x 0.75m. However, part of the wall of the existing building projected out into the trench making the final area excavated 1.1m x 0.60m. A layer of modern topsoil (L25) was removed by hand down onto a layer of post-medieval or medieval topsoil (L27). Excavation was stopped within L27 as the trench was too narrow to work in. This trench was positioned to locate a Roman street. However, a road-spike was pushed a further 20cm below the bottom of the trench and no hard surface was found.

In summary, the following sequence may be suggested for the deposits in this trench (earliest at bottom):

L25: modern topsoil L27: post-medieval or medieval topsoil

Excavation of this trench stopped at a final depth of 31.38m AOD.

#### 7 Finds

#### 7.1 Small Finds

by Nina Crummy

Five copper-alloy objects were recovered, including three late Roman coins. All five items are unconserved. The coins are covered in a thick layer of copper corrosion products and cannot be closely dated. One of the other objects, either an awl, needle or pin, is in better condition but still cannot be accurately identified. The remaining object is a tiny piece of sheet.

```
SF 1. (10) L7. Soil Dump. Roman. Copper-alloy coin. 3rd 4th century.
```

SF 2. (11) L7. Soil Dump. Roman. Copper-alloy coin. 3rd - 4th century.

SF 3. (13) L7. Soil Dump. Roman. Copper-alloy coin. 3rd - 4th century.

SF 4. (16) F3. Robber Trench. Medieval. Tiny fragment of copper-alloy sheet. Maximum dimensions 12mm by 5mm.

SF 6. (45) L21/L29. Soil Dump. Roman. Short awl, needle or pin; complete. Length 44mm, diameter 2.5mm.

# 7.2 Roman pottery

by S Benfield (CAT);

In this report Roman pottery vessel form numbers follow those of the Camulodunum (Cam) Roman pottery type series (Hawkes & Hull 1947, and Hull 1958). Roman pottery fabrics are those devised for *CAR* **10**.

Table 1: Roman pottery fabric codes and the corresponding fabric name used in this report

Fabric code	Fabric name
AA	amphora, all excluding Dressel 20 and Brockley Hill/Verulamium amphora
AJ	amphora, Dressel 20
BA	plain samian forms. BA(CG) Central Gaulish samian
СВ	Colchester red colour-coated roughcast ware
CH	oxidised Hadham wares
CL	Central Gaulish (NE) and Rhenish-type (NF) fine colour-coated wares
CZ	Colchester and other red colour-coated wares
DJ	coarse oxidised and related wares
EA	Nene-Valley colour coated wares
EZ	other fine colour-coat wares, mostly white/buff
FJ	Brockley Hill/Verulamium region oxidised ware
GA	BB1: black –burnished ware, category 1
GB	BB2: black burnished ware, category 2
GP	fine grey wares (Colchester, London-type and north Kent wares)
GX	Other coarse wares, principally locally-produced grey wares
HD	shell-tempered and calcite-gritted wares
HZ	large storage jars and other vessels in heavily-tempered grey wares
KX	black-burnished ware (BB2) types in pale grey ware
MP	Oxfordshire-type red colour-coated wares
MQ	white slipped fine wares and parchment wares
MR	brown colour-coated ware
ON	mica-gilt wares
TN	Oxford mortaria with red/grey fabric and cream slip
TZ	mortaria, Colchester and mortaria imported from the continent

#### Discussion

The Roman pottery recovered during the evaluation is, in the main, typical of that which would be expected from contexts in the town dating from the 2nd to the 4th century (the mid and late Roman periods). However, there is little pottery which can definitely be attributed to the early Roman period (1st century) and none which need be of pre-Flavian date (43 - 69 AD).

The pottery from the mid Roman period includes local colour-coat wares (fabric CZ & CB) and black burnished ware category 2 (fabric GB). There are a number of beakers of form Cam 391, in fabric CB, which date to the 2nd and early 3rd century and a few bead rim dishes of form Cam 37A, in fabric GB, of 2nd or early 3rd century date. Of note are a few sherds of Rhenish wares (fabric CL) which at Colchester appear in the 3rd century (CAR10 p 275).

The pottery of the later Roman period (the mid-3rd – 4th century) is dominated by regional imports. There are fine wares are from the Nene Valley potteries (fabric EA), which are represented by pottery sherds from beakers, and coarse ware forms (jars Cam 279C and bowls Cam 305A) from Dorset (fabric GA) which date from the mid third century onwards. Also, of late Roman date (3rd-4th century; but typical of the 4th century) are products from the Hadham potteries (fabric CH) which are represented by one or two sherds. Among the latest Roman pottery reaching Colchester and present from this site are products from the Oxford potteries (fabrics MP, MQ(D) and TN). Examples of these here include sherds from a flanged bowl (Cam form 136) and mortaria (gritted mixing bowls). Oxford products are known to appear in Colchester in archaeological contexts dated to between *c* 350 and 400 AD, though up to 75% of Oxford wares from the town are recorded as residual pieces in post-Roman contexts (*CAR* 10, 304). From this evaluation Oxford pottery sherds come from F8 (bag 34), L6 (bag 6) and L7 (bag 7).

In contrast to the mid and late Roman periods, identifiable early Roman pottery is very scarce. While some of the pottery represented by sherds may be of 1st century date (eg sherds in fabric DJ which are likely to come from flagons, and sherds from amphoras (other than the Dressel 20 and some Gaulish forms) in fabric group AA), there is little amongst the pottery which need date to the 1st century. The earliest dated pot form from the site is a Cam 243-244/246 bowl (F8 bag 34) which is of 1st – early 2nd century date. Also there is a sherd from a 1st century samian cup of form 33a (F6 bag 28). Otherwise there is nothing which need date earlier than the early 2nd century, and it is noticeable that common 1st century forms such as jars of form Cam 266, bowls of form Cam 218 and beakers of form Cam 108 are not recorded amongst the pottery. In addition, forms and fabrics which are specifically of early Roman pre-Flavian date are absent.

In addition, there are sherds found together (bag 40, L29) representing almost all of a one pot, a Cam 268 jar (dated mid 2nd – late 3rd/early 4th century) though much of the very uppermost part of the pot (rim and shoulder) are missing. This appears to be the remains of a votive pot.

Table 2: Roman pottery by fabric and sherd count

context F/L	context number	find	Roman pottery (no. of sherds)	spot date for Roman pottery in the context
F	2	12	CZ (1) early 2nd - mid-late 3rd GX (10) Roman	residual (early 2nd - mid-late 3rd)
F	3	8	CZ (1) early 2nd - mid-late 3rd GX (6) Roman HZ (1) 1st-2nd/3rd	residual (early 2nd - mid-late 3rd)
F	3	21	CZ (1) early 2nd - mid - late 3rd DJ (2) 1st -2nd EA (1) mid 3rd-4th GB (1) early 2nd – mid-late 3rd GX (8) Cam 268, mid 2nd -early 4th HD (1) ?later 4th HZ (2) 1st-2nd/3rd	residual (mid 3rd-4th ?later 4th)
F	3	25	DJ (1) 1st -2nd GX (4) Roman HZ (1) 1st-2nd/3rd	residual (Roman ?1st-2nd)
F	5	19	AA (2) 1st – earlier 2nd	residual (?1st - 2nd)
F	6	20	BA (1) 2nd - early 3rd DJ (2) 1st -2nd GA (1) ?Cam 279, early 2nd-4th GX (2) Roman MQ (1) Roman	residual (2nd+)
F	6	23	EA (1) mid 3rd-4th GA (2) Cam 279, Cam 305A, mid 3rd-4th	residual (later 4th)

context F/L	context number	find	Roman pottery (no. of sherds)	spot date for Roman pottery in the context
			GB (2) Cam 40B, early 2nd – mid-late 3rd GX (18) Roman KX (2) Cam 305B, mid 3rd-4th MQ (1) later 4th TZ (1) 1st mid-late 3rd	
F	6	28	AA (1) Gaulish amphora, 1st-3rd HZ (1) 1st-2nd/3rd	residual (1st-3rd)
F	6	28	BA (1) form 33a, 1st CZ (1) Cam 392, late 2nd - mid - late 3rd EA (1) beaker base, mid 3rd-4th GB (1) Cam 40A early 2nd - mid-late 3rd GP (1) ?1st-2nd GX (14) Cam 268, Cam 407, mid 3rd- early 4th HZ (1) 1st-2nd/3rd	residual (mid 3rd-4th)
F	6	30	DJ (1) 1st-2nd/3rd CB (1) Cam 391 early 2nd-early 3rd GB (3) early 2nd- mid-late 3rd GX (4) includes half of a lid, Roman	residual (early 2nd- mid 3rd)
F	7	22	CZ (1) Cam 391 early 2nd - early 3rd GX (2) Cam 268, mid 2nd -early 4th MR (1) ?3rd-4th	?3rd-4th
F	7	29	DJ (1) flagon handle, 1st -2nd GX (1) Roman	Roman ?1st-2nd
F	8	34	BA (CG) (2) form 18/31 or 31, 2nd CB (3) Cam 391 (3) early 2nd-early 3rd CZ (2) early 2nd - mid-late 3rd DJ (2) 1st-2nd/3rd GA (1) Cam 279 A/B early 2nd- early 3rd GB (11) Cam 37A, Cam 278, early 2nd - mid-late 3rd GX (17) Cam 243-44/246, Cam 268, mid 2nd-late 3rd/early 4th HZ (1) 1st-2nd/3rd MP (2) (Cam 316) later 4th MQ (1) ?later Roman ON (1) folded beaker TN (1) later 4th	residual (later 4th)
F	8	36	AA (2) 1st-2nd CZ (1) early 2nd- mid-late 3rd DJ (2) 1st-2nd/3rd GB (9) Cam 37A (early 2nd-early 3rd), early 2nd-mid-late 3rd GP (1) dot decorated beaker Cam 122/123, later 1st - late 2nd GX (18) Cam 268 mid 2nd- late 3rd/early 4th HZ (2) 1st-2nd/3rd	residual (early 2nd - early 3rd)
F	8	39	EA (1) beaker base, mid/late 3rd-4th	residual (mid/late 3rd - 4th)
F	9	47	AA (1) handle from Gaulish amphora 1st- 2nd/3rd	1st-2nd/3rd
F	10	44	GB (9) Cam 278 (2 -3 pots) + bowl, early 2nd-mid-late 3rd GX (9) Cam 268, mid 2nd - late 3rd/early 4th TZ (1) 1st-2nd/3rd	later 2nd - earlier 3rd
F	10	48	CB (2) Cam 391, early 2nd-early 3rd GX (12) Roman	early 2nd-early 3rd
L	2	2	GX (1) Roman	residual (Roman)
L	4	4	AJ (1) Dressel 20, 1st - early 3rd CH (2) late 3rd - 4th - probably 4th CZ (1) Cam 407, mid - late 3rd DJ (3) 1st -2nd GA (1) Cam 279, early 2nd - 4th GB (2) early 2nd - mid-late 3rd GX (7) Cam 268, mid 2nd -early 4th HZ (2) 1st-2nd/3rd	residual (late 3rd - 4th - probably 4th)

context	context	find	Roman pottery (no. of sherds)	spot date for Roman
F/L	number	IIIIU	Troman policity (no. or sherds)	pottery in the context
L	4	15	DJ (1) 1st -2nd	residual
			EA (1) mid 3rd - 4th	(mid 3rd - 4th)
			GX (6) Roman	
L	4	17	KX (1) ?Cam 278 early 2nd - mid-late 3rd	residual
	_		D1(4) 4 ( 0 )	(early 2nd - mid-late 3rd)
L	5	5	DJ (1) 1st -2nd	residual
<b>—</b>			GX (4) Cam 268, mid 2nd -early 4th	(2nd-3rd)
L	6	6	GB (1) early 2nd - mid-late 3rd GX (2) Roman	residual (later 4th)
			TN (1) later 4th	(later 4tri)
L	7	7	BA (1) form 80, later 2nd - early 3rd	later 4th
_	,	,	GX (1) ?Cam 268, mid 2nd -early 4th	
			MQ(D) (1) later 4th	
L	7	14	CL(NE) (1) 3rd	3rd - 4th
			EZ ?EA (1) 2nd-4th ?mid 3rd-4th	
			GA (1) ?Cam 279, early 2nd-4th	
			GX (3) Roman	
L	7	27	AJ (10) Dressel 20, 1st - early 3rd	mid 3rd - 4th
			BA (1) form 80, later 2nd - early 3rd	
			CL(NF) (1) 3rd	
			CZ (2) early 2nd - mid-late 3rd	
			EA (1) mid 3rd - 4th	
<b>—</b>	7	07	GX (5) Roman	4 at a a why O wal
L	7 8	27 9	AJ (10) Dressel 20, 1st - early 3rd AA (1) 1st-earlier 2nd	1st-early 3rd residual
L	٥	9	DJ (1) 1st-earlier 2rid	(early 2nd - mid-late 3rd)
			GB (2) early 2nd - mid-late 3rd	(early 211d - Illid-late 31d)
			GX (9) Roman	
L	10	37	DJ (4) 1st-2nd/3rd	residual
		-		(?1st-2nd)
L	18	32	EA (1) beaker base sherd (joins F8 bag 39),	residual
			mid/late 3rd-4th	(mid/late 3rd - 4th)
L	19	33	BA (1) ?2nd	residual
			GX (5) Roman	(?2nd+)
L	21	43	AA (1) Gaulish amphora 1st-2nd/3rd	early 2nd - early-mid 3rd
			BA (1) form 33, 1st	
			CB (2) Cam 391 (2) early 2nd-early 3rd	
			GB (7) Cam 278, Cam 40B, early 2nd - mid-	
			late 3rd GX (12) Cam 268, mid 2nd – late 3rd/early 4th	
L	23	41	GX (12) Carri 208, find 2rid – rate 3rd/early 4th	Roman ?1st-2nd
L	25	49	DJ (1) 1st-2nd/3rd (though possibly CH 4th)	residual
-		.0	GB (1) Cam 39, early 2nd- mid-late 3rd	(early 2nd-3rd ?4th)
			GX (4) Roman	(====, ================================
			TZ (1) 1st-2nd	
L	26	46	DJ (1) 1st-2nd/3rd	early 2nd - early 3rd
			CB (1) early 2nd-mid 3rd	
			FJ (1) possibly fabric FJ, 1st-early 2nd	
			GB (5) Cam 37A (early 2nd-early 3rd), Cam	
			39, early 2nd-mid-late 3rd	
	_		GX (18) includes lid sherd, Roman	
L	29	40	GX (37 sherds, some large), Cam 268 jar,	mid 2nd - late 3rd/early 4th
			almost all of one pot though much of shoulder	
			and rim missing, mid 2nd - late 3rd/early 4th	

# 7.3 Post-Roman pottery

by Howard Brooks (CAT) to follow in archive report

# 7.4 Other finds

by Howard Brooks (CAT)

The list below excludes those finds listed in the finds reports above.

# D = discarded

Context Number	Find Number	Quantity	Weight (in g)	Description of Find	D	Finds date	Context date
F3	8	2	689	tegula flanges		Roman	medieval
F3	8	1	21	tile	D	Roman	medieval
F3	8	2	367	imbrex	D	Roman	medieval
F3	8	1	201	brick	D	Roman	medieval
F3	8	1	10	animal bone		-	medieval
F3	8	2	20	fe concretions		-	medieval
F3	21	8	1949	tegula flanges		Roman	medieval
F3	21	141	141	curious imbrex? piece		Roman	medieval
F3	21	1	160	tegula flange		Roman	medieval
F3	21	3	58	tile/brick	D	Roman	medieval
F3	21	1	16	tessera?		Roman	medieval
F3	21	5	69	animal bones		-	medieval
F3	25	2	557	tegula flanges		Roman	medieval
F3	25	2	80	tesserae		Roman	medieval
F3	25	1	189	brick		Roman	medieval
F3	25	5	657	imbrex	D	Roman	medieval
F3	25	1	137	tegula	D	Roman	medieval
F3	25	7	124	animal bone		-	medieval
F5	19	1	227	tegula flange		Roman	20th-21st cent
F6	20	1	60	box tile		Roman	medieval?
F6	20	1	46	animal bone		-	medieval?
F6	23	1	554	opus signinum lump	D	-	medieval?
F6	23	5	108	oyster shells	D	-	medieval?
F6	23	7	63	animal bone	_	-	medieval?
F6	23	2	4	charcoal	D	-	medieval?
F6	23	1	176	tegula flange		Roman	medieval?
F6	23	1	189	buff tegula flange?		Roman	medieval?
F6	23	2	100	tegula	D	Roman	medieval?
F6	23	1	25	tessera	_	Roman	medieval?
F6	23	1	20	septaria	D	-	medieval?
F6	23	1	31	slag	D	-	medieval?
F6	28	1	36	brick	D	Roman	medieval?
F6	28	1	242	oyster shells		Roman	medieval?
F6	28	3	87	animal bone		-	medieval?
F6	28	1	906	mortar from under imbrex		-	medieval?
F6	28	4	1274	tegula flanges		Roman	medieval?
F6	28	1	61	buff tile	D	Roman	medieval?
F6	28	1	12	fe nail	D	-	medieval?
F6	30	6	7	red painted wall plaster		Roman	medieval?
F6	30	6	102	animal bone		-	medieval?
F6	30	1	41	oyster shell	D	-	medieval?
F7	22		52	i	D	Roman?	late Roman
F7	22	1	10	pale brown mortar lumps septaria lump	D	Roman?	late Roman
F7	22	1	21	brick	D	Roman	late Roman
F7	22	1	6	tile	U	Roman	late Roman
					_		
F7	29	1	48	buff brick	D	Roman	late Roman
F7	29	1	9	brick	D	Roman	late Roman
F7	29	3	25	brown mortar lump		Roman?	late Roman
F7	29	1	1	Glass		modern-intrusive?	late Roman
F7	29	1	14	fe nail		Roman?	late Roman
F7	29	1	2	fe blade end? SMALL FIND		Roman?	late Roman
F7	29	1	10	fe stud? SMALL FIND		Roman?	late Roman
F7	29	1	32	animal bone		Roman?	late Roman
F8	34	11	392	pale brown mortar lumps	D	-	medieval?
F8	34	3	64	oyster shell	D	-	medieval?
F8	34	1	8	whelk shell	D	-	medieval?
F8	34	1	1	mussell shell	D	-	medieval?
F8	34	1	10	septaria	D	-	medieval?
F8	34	15	193	animal bone		-	medieval?
F8	34	1	58	buff imbrex		Roman	medieval?
F8	36	3	27	animal bones		-	medieval?
F8	36	4	106	oyster shell	D	-	medieval?
F8	36	1	9	whelk shell	D	-	medieval?

F8	36	1	10	tile scrap	D	Roman	medieval?
F8	36	1	109	septaria	D	-	medieval?
F8	36	4	117	pale brown mortar lumps	D	-	medieval?
F9	47	8	6892	brick	_	Roman	Roman
F9	47	7	2369	tile		Roman	Roman
F9	47	5	1249	imbrex		Roman	Roman
F9	47	1	870	septaria		Roman?	Roman
F10	38	4	21	fe lumps		Roman?	Roman
F10	38	1	3	animal bone		Roman?	Roman
F10	38	1	11	oyster shell	D	Roman?	Roman
F10	44	1	10	fe nail		Roman?	Roman
F10	44	2	25	animal bones		Roman?	Roman
F10	48	2	4	red painted wall plaster		Roman	Roman
L1	1	1	142	brick, 48mm thick	D	post-medieval	20th-21st cent
L1	1	1	8	peg tile	D	post-medieval	20th-21st cent
L1	1	3	37	brick/tile frags	D	-	20th-21st cent
L1	1	2	17	fe nails	D	-	20th-21st cent
L1	1	1	14	fe frag	D	-	20th-21st cent
L1	1	2	14	oyster shell	D	-	20th-21st cent
L1	1	2	6	glass	D	modern	20th-21st cent
L1 L1	<u> </u>	2	3	animal bone	D D	-	20th-21st cent 20th-21st cent
L1	31	1	138	fabric 48d plate tile	D	Roman	20th-21st cent
L1	31	4	271	brick	D	post-medieval	20th-21st cent
L1	31	2	9	animal bone	U	post-medievai	20th-21st cent
L1	31	3	8			noot modioval	20th-21st cent
L1	31	1	9	clay pipe stem fe nail	D	post-medieval	20th-21st cent
L1	31	2	15	glass	D	post-medieval	20th-21st cent
L1	31	1	4	coke	D	post-medievai	20th-21st cent
L2	2	6	310	slag	D	post-med/mod	20th-21st cent
L2	2	4	227	peg tiles	D	post-med/mod	20th-21st cent
L2	2	6	83	brick/tile frags	D	post-med/mod	20th-21st cent
L2	2	1	61	brick frag	D	Roman	20th-21st cent
L2	2	2	26	flowerpot frags fabric 51b	D	19th-20th century	20th-21st cent
L2	2	1	13	fe nail	D	-	20th-21st cent
L2	2	2	10	animal bone	D	-	20th-21st cent
L2	2	1	11	Elizabeth II florin, 1962		1962	20th-21st cent
L2	2	1	2	clay pipe stem		post-med	20th-21st cent
L2	2	1	4	greyware sherd		Roman	20th-21st cent
L2	2	2	4	fabric 48d sherds	_	19th-20th	20th-21st cent
L3	3	1	39	oyster shell	D	474-404-0	20th-21st cent
L3	3	12	194	post-medieval bottle frags	D	17th-18th?	20th-21st cent
L3 L3	3	1	20 6	peg tile clay pipe bowl and stem frag	D	post-medieval post-medieval	20th-21st cent 20th-21st cent
L3	3	1	15	flowerpot rim fabric 51b	D	19th-20th century	20th-21st cent
L3	3	1	22	horn core		-	20th-21st cent
L4	4	5	243	tegula	D	Roman	20th-21st cent
L4	4	3	223	buff brick frags	D	Roman	20th-21st cent
L4	4	1	81	brick	D	Roman	20th-21st cent
L4	4	1	20	peg tile	D	post-medieval	20th-21st cent
L4	4	2	48	oyster shell	D	-	20th-21st cent
L4	4	4	38	animal bone	D	-	20th-21st cent
L4	4	1	11	fe nail	D	-	20th-21st cent
L4	4	2	26	tesserae	_	Roman	20th-21st cent
L4	15	1	1	tile sliver	D	-	20th-21st cent
L4	17	1	14	oyster shell	D	Part - :-	20th-21st cent
L4	18	5 2	583	tegula flanges	<u> </u>	Roman	20th-21st cent
L6 L6	6	1	361 29	imbrex tile	D D	Roman	post-med
L6	6	7	58	animal bone	ט	Roman Roman	post-med post-med
					Г		-
L6 L6	6	1	37	pale brown mortar lump	D	Roman? Roman	post-med
			486	tegula flange			post-med
L6	6	3	31	glass	<u> </u>	Roman	post-med
L6	6	1	11 7	oyster shell	D	- nost modioval	post-med
L6 L7	6 7	4	41	clay pipe bowl oyster shell	D	post-medieval Roman?	post-med Roman
L7		5	16	animal bone	ט	Roman?	Roman
L/		J	10	ariiriai bori <del>c</del>		Noman:	Noman

L7 7 1 65 box tile	Roman	Roman
L7 7 3 13 whelk shells D	Roman?	Roman
L7 7 1 17 fe nail	Roman?	Roman
L7 14 2 31 pale brown mortar lumps D	Roman?	Roman
L7 14 1 3 whelk shell D	Roman?	Roman
L7 14 5 65 oyster shell D	Roman?	Roman
L7 14 2 47 fe nail	Roman?	Roman
L7 14 6 54 animal bone	Roman?	Roman
L7 27 3 31 tile D	Roman	Roman
L7 27 1 10 fe nail	Roman?	Roman
L7 27 11 35 animal bone	Roman?	Roman
L7 27 11 35 anima bone  L7 27 1 77 tegula flange	Roman?	Roman
L7 27 1 110 septaria D	Roman?	Roman
L8 9 2 85 peg tiles D	post-medieval	med/post-med
L8 9 3 244 tegula flats D	Roman	med/post-med
L8 9 1 12 septaria D	-	med/post-med
L8 9 1 16 brick D	modern	med/post-med
L8 9 6 67 brick D	Roman	med/post-med
L8 9 1 10 oyster D	-	med/post-med
L8 9 1 9 glass D	modern	med/post-med
L8 9 1 7 Hedingham fine ware body	med/post-med	med/post-med
sherd	mod/poor mod	mod/poor mod
L8 9 1 2 fabric 20 sherd	med/post-med	med/post-med
L8 9 7 88 animal bones		med/post-med
L10 37 1 125 tegula	Roman	medieval
L10 37 4 54 animal bone	-	medieval
L10 37 1 2 charcoal	_	medieval
L18 32 1 105 brick D	post-medieval	20th-21st cent
L18 32 1 12 tile D	Roman	20th-21st cent
L18 32 1 19 peg tile D	post-medieval	20th-21st cent
L18 32 1 14 clinker D	-	20th-21st cent
L19 33 1 170 brick D	20th century	post-med
L19 33 2 100 imbrex frags D	Roman	post-med
L19 33 4 54 tegula frags D	Roman	post-med
L19 33 2 27 animal bones D	-	post-med
L19 33 1 5 glass D	modern	post-med
L19 33 1 6 fe nail D	-	post-med
L19 33 1 2 charcoal D	-	post-med
L19 33 5 34 clay tobacco pipe stem and	post-medieval	post-med
bowl fragments		
L21 43 50 10 much degraded glass sherd	Roman?	Roman
L21 43 3 14 red painted wall plaster	Roman	Roman
L21 43 8 286 oyster shell	Roman?	Roman
L21 43 1 19 clam shell?	Roman?	Roman
L21 43 1 2 mussel shell	Roman?	Roman
L21 43 8 47 animal bone	Roman?	Roman
L21 43 1 49 pale brown mortar D	Roman?	Roman
L21 43 1 20 septaria D	Roman?	Roman
L21 43 1 16 buff tessera?	Roman	Roman
L21         43         2         3         charcoal           L21         43         1         3         tile spall         D	Roman?	Roman
L21         43         1         3         tile spall         D           L21         43         1         25         fe nails	Roman Roman?	Roman Roman
		Roman
L21         43         1         12         fe lump           L23         41         1         718         brick, 50mm thick         D	Roman? Roman	early Roman
LES 41 1 1 10 DHCK, SUITING D	Roman	early Roman
1 23 41 1 281 imbrey fragment D	ixuman	- cany ivullan
L23 41 1 281 imbrex fragment D		
L23 41 2 81 daub/brick D	Roman	early Roman
L23         41         2         81         daub/brick         D           L23         41         1         7         wall plaster - no face         D	Roman Roman	early Roman early Roman
L23         41         2         81         daub/brick         D           L23         41         1         7         wall plaster - no face         D           L23         41         2         18         animal bone	Roman	early Roman early Roman early Roman
L23       41       2       81       daub/brick       D         L23       41       1       7       wall plaster - no face       D         L23       41       2       18       animal bone         L25       42       1       3       animal bone	Roman Roman Roman?	early Roman early Roman early Roman 20th-21st cent
L23       41       2       81       daub/brick       D         L23       41       1       7       wall plaster - no face       D         L23       41       2       18       animal bone         L25       42       1       3       animal bone         L25       42       1       1       clay pipe stem	Roman Roman Roman? - post-medieval	early Roman early Roman early Roman 20th-21st cent 20th-21st cent
L23       41       2       81       daub/brick       D         L23       41       1       7       wall plaster - no face       D         L23       41       2       18       animal bone         L25       42       1       3       animal bone         L25       42       1       1       clay pipe stem         L25       49       25       349       animal bone       D	Roman Roman Roman?	early Roman early Roman early Roman 20th-21st cent 20th-21st cent 20th-21st cent
L23         41         2         81         daub/brick         D           L23         41         1         7         wall plaster - no face         D           L23         41         2         18         animal bone           L25         42         1         3         animal bone           L25         42         1         1         clay pipe stem           L25         49         25         349         animal bone         D           L25         49         3         41         fe lumps         D	Roman Roman Roman? - post-medieval -	early Roman early Roman early Roman 20th-21st cent 20th-21st cent 20th-21st cent 20th-21st cent
L23       41       2       81       daub/brick       D         L23       41       1       7       wall plaster - no face       D         L23       41       2       18       animal bone         L25       42       1       3       animal bone         L25       42       1       1       clay pipe stem         L25       49       25       349       animal bone       D         L25       49       3       41       fe lumps       D         L25       49       2       46       peg tile       D	Roman Roman? - post-medieval - post-medieval	early Roman early Roman early Roman 20th-21st cent 20th-21st cent 20th-21st cent 20th-21st cent 20th-21st cent
L23     41     2     81     daub/brick     D       L23     41     1     7     wall plaster - no face     D       L23     41     2     18     animal bone       L25     42     1     3     animal bone       L25     42     1     1     clay pipe stem       L25     49     25     349     animal bone     D       L25     49     3     41     fe lumps     D       L25     49     2     46     peg tile     D       L25     49     6     269     tile     D	Roman Roman?	early Roman early Roman early Roman 20th-21st cent 20th-21st cent 20th-21st cent 20th-21st cent 20th-21st cent 20th-21st cent
L23       41       2       81       daub/brick       D         L23       41       1       7       wall plaster - no face       D         L23       41       2       18       animal bone         L25       42       1       3       animal bone         L25       42       1       1       clay pipe stem         L25       49       25       349       animal bone       D         L25       49       3       41       fe lumps       D         L25       49       2       46       peg tile       D	Roman Roman? - post-medieval - post-medieval	early Roman early Roman early Roman 20th-21st cent 20th-21st cent 20th-21st cent 20th-21st cent 20th-21st cent

L25	49	1	3	window glass	D	modern	20th-21st cent
L25	49	1	9	stoneware (fabric 45m) jam	D	19th-20th cent	20th-21st cent
				jar frag			
L25	49	4	64	fabric 40 PMRE sherds		med/post-med	20th-21st cent
L25	49	2	113	fabric 21a Colchester-type		med/post-med	20th-21st cent
				ware handle frags			
L26	46	2	76	oyster shell		Roman?	Roman
L26	46	1	10	tile	D	Roman	Roman
L26	46	2	7	white painted wall plaster		Roman	Roman
L26	46	1	13	fe nail		Roman?	Roman
L26	46	2	4	mussel shell		Roman?	Roman
L26	46	8	100	animal bone		Roman?	Roman

Trench 4, layer 4 finds quantification
Roman brick and tile debris was very common in all contexts, and was fully quantified in the topsoil layer (Layer 4 or L4) in Trench 4 (or T4), as follows:

Туре	Number of fragments	total weight (grammes)
Roman brick	9	3060
Roman tile (tegula)	13	872
Tegula with flange	5	610
Imbrex	2	110
unident tile/Brick	13	350
beach pebble	2	172
septaria	21	3086
peg tile	3	159
mortar lump	2	208
totals	70	8,627

### 8 Discussion

- **8.1** A total of five modern service trenches, two modern walls (one with an associated robber trench), 15 modern and post-medieval/medieval layers, two medieval features, 14 Roman layers, and four Roman features were recorded within the five evaluation trenches.
- **8.2** Once the modern, post-medieval and medieval features/layers were removed a series of archaeologically significant Roman deposits was revealed within the trenches.
- 8.3 The archaeologically significant deposits of each trench can be summarised as follows: Trench 1 the one and only significant archaeological deposit within Trench 1 was a layer of soil (L20) that had been dumped from the demolition of an earlier Roman structure/house to raise the ground level for a later Roman building. No dating evidence was recorded from this layer.

Trench 2 – Trench 2 had a number of significant Roman deposits within it. The latest Roman feature was wall F9, which had been partially robbed away by medieval robber trench F3. This wall had been cut through four Roman layers, which included one soil dump (L9) which sealed three probable earlier floors/surfaces (L14, L15, L16/L17). The wall itself sealed a further three earlier floor or dump layers (L22, L23, L24). The earliest layers appear to be 1st to 2nd century in date while the latest layer dated to the later 2nd century. These dates would mean that the wall within this trench is at least late 2nd century (if not 3rd century) in date.

Trench 3 – Trench 3 also contained the remains of a Roman wall (F4) which cut through a layer of dumped soil (L7). The pottery recorded from L7 dates from the 3<sup>rd</sup> to the 4<sup>th</sup> century, meaning that the wall is also probably 3<sup>rd</sup>/4<sup>th</sup> century in date.

Trench 4 – Trench 4 contained a series of Roman dump layers (L21, L26, L28 and L29). These layers sealed a mortared structure (F12) which could either be identified as part of an earlier wall or floor. Layers L21 and L26 dated from the early 2nd to the early-mid 3rd century. An almost complete pot was found within the topmost level of L29. This pot was probably placed here as a foundation deposit of a later building that would have been erected over L29. So, rather than using this pot to date L29, we should perhaps instead see it as providing a date (mid 2nd to the late 3rd/early 4th century) for the construction of this late Roman building.

Trench 5 – No Roman deposits were revealed within Trench 5.

- 8.4 In conclusion, there were various significant archaeological deposits located within four of the five trenches. The Roman remains are mainly structural in nature and are likely to have been the result of several phases of building activity on the site. Later building activity seems to date from the 3rd to the 4th century, while earlier activity (represented mainly within Trench 2) dates from the 1st to the 2nd century. Finds recovered from the site included large quantities of building material (brick, tile, imbrex, stone, mortar and wall plaster) as well as domestic material such as pottery, animal bone, oyster and other shell, and three late Roman coins.
- 8.5 All five trenches showed that the highest significant deposits were Roman in date, and lay at (no higher than) 1.50m below modern ground on the south side of the site (Trench 5), and at between 0.70-1.00m below modern ground on the north side of the site (Trenches 1-4). In terms of absolute heights AOD, the top of the Roman deposits was below 31.38 on the south side of the site (Trench 1), and between 31.62m and 31.97m AOD on the north side (Trenches 1-4).

## 9 Archive deposition

The finds and the paper and digital archive are held by the Colchester Archaeological Trust at 12 Lexden Road, Colchester, Essex CO3 3NF, but both will be permanently deposited with Colchester Museums under accession code 2005.87.

## 10 Acknowledgements

CAT is grateful to the Balkerne Gardens Trust PLC for commissioning and funding the work, via Stanley Bragg Partnerships. We are grateful to the Balkerne Gardens Trust for on-site welfare provision, and for the interest and encouragement of the site staff under Mrs Amanda Westbrooke. We are grateful to Stanley Bragg Partnerships for kindly providing plans and guidance on planning matters.

The fieldwork was carried out by Nicky Garland, Jessamy Doman, and Howard Brooks of CAT. The site was supervised by Howard Brooks; manual plans were drawn by Nicky Garland and Jessamy Doman; and the site digital survey was carried out by Chris Lister. The site plans and sections were inked by Emma Spurgeon and digitised and labelled by Maureen MacDonald.

The project was monitored by Martin Winter, Colchester Borough Council Archaeology Officer.

# 11 References

CAR 1	1981	Colchester Archaeological Report 1: Aspects of Anglo- Saxon and Norman Colchester, by Philip Crummy
CAR 3	1984	Colchester Archaeological Report 3: Excavations at Lion Walk, Balkerne Lane, and Middleborough, Colchester, Essex, by Philip Crummy
CAR 6	1992	Colchester Archaeological Report 6: Excavations at Culver Street, the Gilberd School, and other sites in Colchester 1971-85, by Philip Crummy
CAR 9	1993	Colchester Archaeological Report 9: Excavations of Roman and later cemeteries, churches and monastic sites in Colchester, 1971-88, by Nina Crummy, Philip Crummy and Carl Crossan
CAR <b>10</b>	1999	Colchester Archaeological Report 10: Roman pottery from excavations in Colchester 1971-1986, by R Symonds and S Wade, ed by P Bidwell and A Croom
CAT	1999	Policies and procedures
Colchester	2002	Guidelines on standards and practices for archaeological
Museums		fieldwork in the Borough of Colchester
Colchester	2003	Guidelines on the preparation and transfer of
Museums		archaeological archives to Colchester Museums
Crummy, P	1997	City of Victory. The story of Colchester – Britain's first
G. G, , .		Roman town. Colchester Archaeological Trust.
EAA 3	1997	Research and archaeology: a framework for the Eastern
		Counties 1. Resource assessment, East Anglian
		Archaeology, Occasional Papers, 3, ed by J Glazebrook
EAA 8	2000	Research and archaeology: a framework for the Eastern
2,010	2000	Counties 2. Research agenda and strategy, Eastern
		Anglian Archaeological Occasional Papers, <b>8</b> , ed by N
		Brown & J Glazebrook
EAA <b>14</b>	2003	Standards for field archaeology in the East of England,
		East Anglian Archaeological Occasional Papers, <b>14</b> , by D
		Gurney
Hawkes, C F C,	1947	Camulodunum, report on the first excavations at
& Hull, M R	1011	Colchester, 1930-39, RRSCAL, <b>14</b>
Hull, M R,	1958	Roman Colchester, RRSCAL, <b>20</b>
IFA	1999	Standard and guidance for an archaeological field
11 /3	1000	evaluation
IFA	2001	Standard and guidance for the collection, documentation,
11 / 1	2001	conservation and research of archaeological materials
MAP 2	1991	Management of archaeological projects, 2nd edition
1V1/7\1	1001	(English Heritage)
		(English Hemage)

# 12 Glossary

context	specific location on an archaeological site, especially one where
	finds are made, usually a layer or a feature
dump	dumped soil (sometimes before construction)
feature	an identifiable man-made structure or excavation such as a pit, a wall, a drain, a floor

IFA Institute of Field Archaeologists

make-up soil dumped to make up ground level before construction

medieval period from AD 1066 to c AD 1500

modern period from the 20th century onwards to the present

NGR National Grid Reference

natural geological deposit undisturbed by human activity

post-medieval period from c 1500 to c 1900

Roman the period from AD 43 to AD 410 approximately

small find an interesting, precious, or unusual find (ie coin, brooch)

U/S unstratified, ie no context septaria a local mudstone

## © Colchester Archaeological Trust 2005

# **Distribution list:**

Stanley Bragg Partnership Ltd
Balkerne Gardens Trust
Martin Winter, Archaeology Officer for Colchester Borough Council
Essex Historic Environment Record, Essex County Council



## **Colchester Archaeological Trust**

12 Lexden Road, Colchester, Essex CO3 3NF

tel.: (01206) 541051 tel./fax: (01206) 500124

email: archaeologists@catuk.org

Checked by: Philip Crummy

Date: 26/8/05

# **Appendix 1: AOD Heights**

	T1	T2	T3	T4	T5
AOD height of modern ground level at	32.91	32.80*1	32.65*2	32.08	32.88
trench top					ļ
AOD height of top of significant	31.97	31.78	31.85	31.62	level not
archaeology					reached
AOD height of limit of excavation	31.89	30.48	31.49	30.87	31.38

<sup>\*1</sup> AOD height of modern ground level at trench top in T2 is an approximation as the ground level stepped down from concrete to flower bed and then the ground level of the flower bed slopes away to the north.

<sup>\*2</sup> AOD height of modern ground level at trench top in T3 is an approximation as the ground level slopes away to the north.

# Appendix 2: context data

Context Number	Trench Number	Description of Context	Date of Context	Finds Numbers
F1	2, 3	robber trench	late 20th cent	
F2	2, 3	wall	post-medieval	
F3	2	robber trench	medieval	8, 12, 16, 21, 25
F4	3	tile wall	late Roman	
F5	4	electrical counduit	late 20th/early 21st century	19
F6	4	fill of F8	medieval?	20, 23, 28, 30
F7	3	construction cut of wall F4	late Roman	22, 29
F8	4	robber trench/pit	medieval?	34, 35, 36, 39
F9	2	wall foundation	Roman	47
F10		BECAME L28		38, 44, 48
F11	2	small cut through F9	Roman	
F12	4	edge of mortared structure - floor or wall	Roman	
L1	1	topsoil	modern	1, 31
L2	2	topsoil	modern	2
L3	3	topsoil	modern	3
L4	4	topsoil	modern	4, 15, 17, 18
L5	4	fill of F8	medieval?	5
L6	3	topsoil	modern/post-medieval	6
L7	3	soil dump	Roman	7, 10, 11, 13, 14, 26, 27
L8	2	topsoil	medieval/post-medieval	9
L9	2	soil dump	Roman	
L10	2	fill of F3	medieval	37
L11	2	fill of F3	medieval	
L12	2	fill of F3	medieval	
L13	2	fill of F3	medieval	
L14	2	clay floor	mid Roman	
L15	2	gravel layer	mid Roman	
L16	2	clay layer	early Roman	
L17	2	burnt patches (Boudican?) in L16	early Roman	
L18	1	topsoil	modern	32
L19	1	lower topsoil	post-medieval	33
L20	1	soil dump	Roman	
L21	4	soil dump	Roman	40, 43, 45
L22	2	gravel layer sealed by Roman foundation F9	early Roman	
L23	2	clay layer sealed by Roman foundation F9	early Roman 41	
L24	2	clay layer sealed by Roman foundation F9	early Roman	
L25	5	topsoil	modern 42, 49	
L26	4	soil dump	Roman 46	
L27	5	lower topsoil	post-medieval/medieval	
L28	4	soil dump	Roman	
L29	4	soil dump	Roman	

Find number 24 - VOID

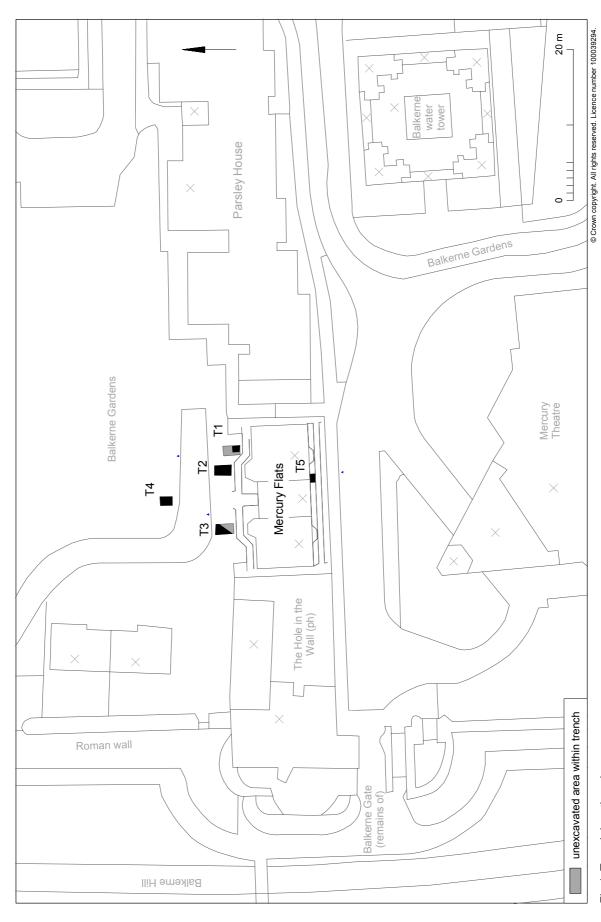
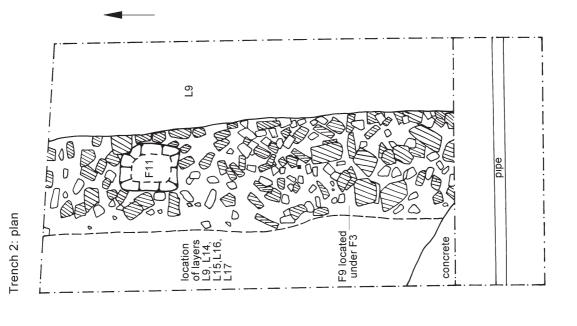


Fig 1 Trench location plan.



Trench 1: north-facing section

Trench 1: north-facing section

Page

L18

Pullding debris

L19

Stone

Rey

Rey

Rey

Another

Continue

Another

Fig 2 Trench 1: section and Trench 2: plan.

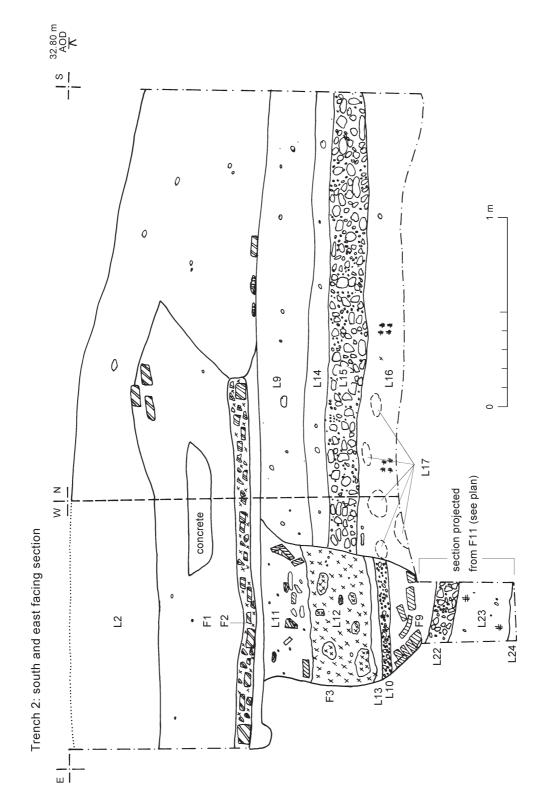


Fig 3 Trench 2: section.

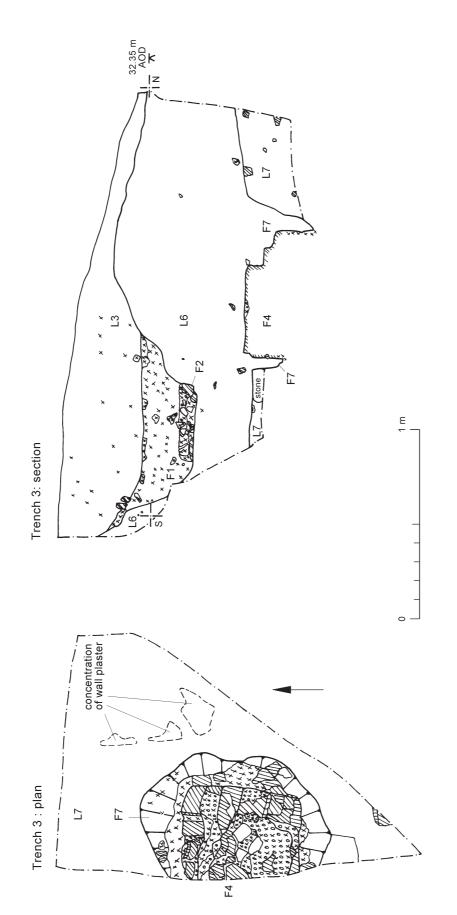
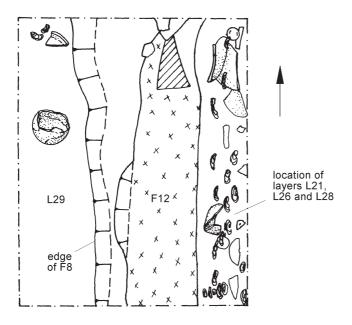


Fig 4 Trench 3: plan and section.

Trench 4: plan





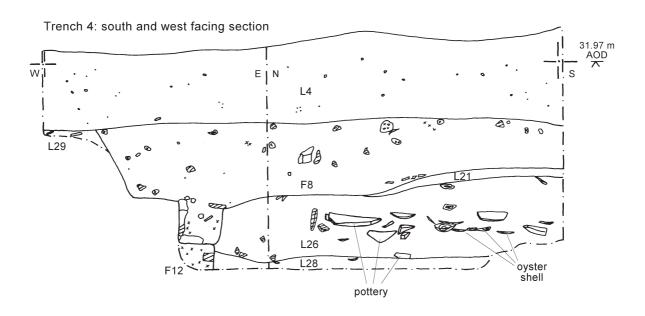
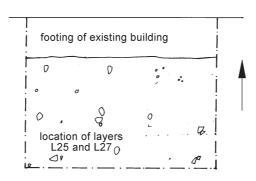


Fig 5 Trench 4: plan and section.

Trench 5: plan



Trench 5: east-facing section

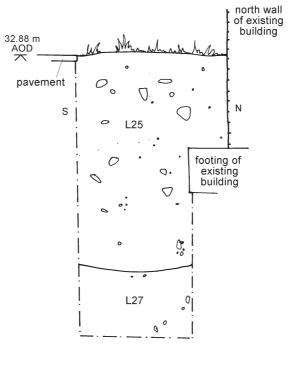


Fig 6 Trench 5: plan and section.

# **Essex Historic Environment Record/** Essex Archaeology and History

# **Summary sheet**

Site address: Mercury Flats, Balkerne Gardens, Colchester, Essex				
Parish: Colchester	District: Colchester Borough			
NGR: TL 9927 2530	Site code:			
	Museum accession code 2005.87			
Type of work: Evaluation	Site director/group:			
	Colchester Archaeological Trust			
Date of work:	Size of area investigated:			
July-August 2005	Five small trenches			
Location of finds/curating museum:	Funding source:			
Colchester Museums	Developer			
Further seasons anticipated?	Related EHER nos:			
uncertain				
Final report: CAT Report 331 and summary in EAH				

**Periods represented:** Roman, medieval, post-medieval, modern

## Summary of fieldwork results:

This site lies in insula 17 of the Roman town just a few metres away from the west gate (Balkerne Gate) that gave access to the main Roman route to London (Londinium) via Chelmsford (Caesaromagus).

It is proposed to demolish an existing building, and rebuild on the same site. The archaeological evaluation had two main aims: first, to measure the position of the highest significant archaeological deposits in relation to modern ground level; second, to assess their date, importance, and condition.

Five evaluation trenches were cut, four to the north of the present Mercury Flats, and one to the south (ie on the Mecury Theatre side). All five trenches showed that the highest significant deposits were Roman in date, and lay at (no higher than) 1.50m below modern ground on the south side of the site, and between 0.70-1.00m below modern ground on the north side of the site. In terms of absolute heights AOD, the top of the Roman deposits was below 31.38 on the south side of the site, and between 31.62m and 31.97m AOD on the north side.

As well as a number of modern, post-medieval and medieval features and layers the archaeological remains exposed included two in situ Roman walls (one partially robbed), a Roman mortared structure (either a floor or a wall), several Roman floor and dump layers and a complete Roman pot probably buried as a foundation deposit. A large quantity of Roman material (brick and tile, pottery, animal bone, etc) was recovered from the site including three late Roman coins.

Previous summaries/reports: None	
Author of summary:	Date of summary:
Howard Brooks and Laura Pooley	August 2005